166.24 ACRES DOUGLAS COUNTY LAND - FRIDAY, FEBRUARY 26TH AT 10:30AM -

Auction will be held on the property, come prepared to buy!



"We Sell The Earth And Everything On It!" 800.251.3111 | Marion, SD | WiemanAuction.com Wieman Land & Auction Inc., 44628 SD HWY 44, Marion SD 57043



+- 166.24 ACRES CLARK TOWNSHIP DOUGLAS COUNTY TILLABLE LAND AT AUCTION FRIDAY FEBRUARY 26TH 10:30 A.M.

166.24 acres of tillable ground in the tightly held Clark Township of Douglas County, SD. Land has excellent soil ratings with several challenging areas in wetter years. Auction will be held on the property, come prepared to buy!

LEGAL: The SE 1/4 of Section 20, Township 99N Range 66W Douglas County, SD **LOCATION:** From Dakota Christian School, go ½ mile south on west side of road or from SD Hwy 44 and 376th Ave, go ½ mile south.

- +- 166.24 acres of tillable non-improved farmland (final acres subject to survey)
- Soil production rating of 75.1. Predominant soils include Eakin-Ethan complex, Highmore-Walke silt loams, Tetonka silt loams and others
- Land is under lease for 2021 and buyer will receive all cash rent for the 2021 crop year and will gain full possession for 2022 crop year
- Annual Real Estate Taxes are \$2,605.82

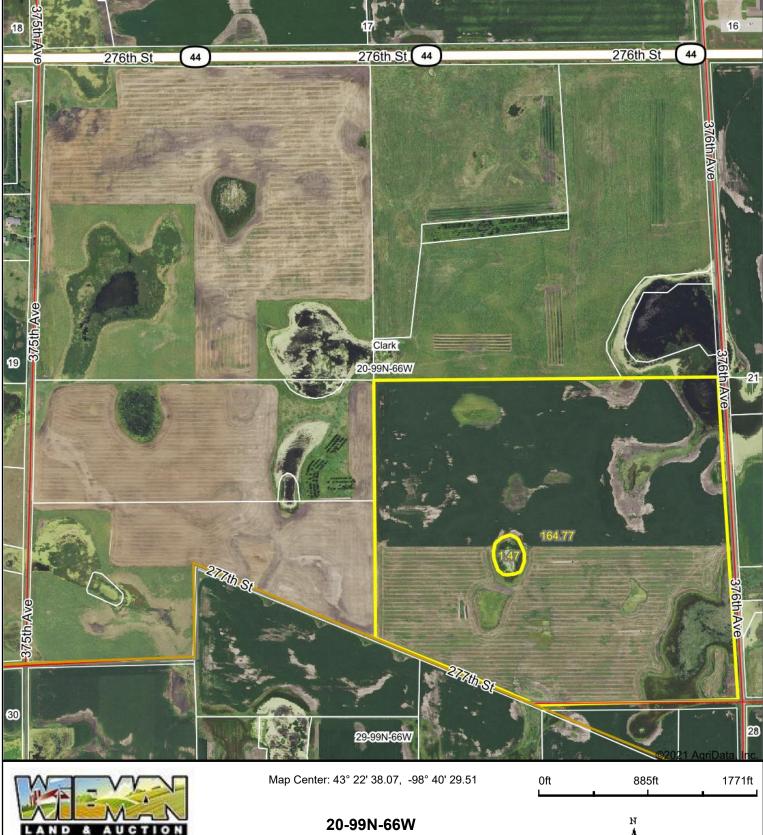
TO INSPECT THE PROPERTY: We invite you to inspect the property at your convenience. Buyers packets can be mailed out by calling the auctioneers at 800-251-3111 or visit <u>www.wiemanauction.com</u> for a buyers packet and view drone video footage of the property.

TERMS: Cash sale with 10% non-refundable down payment auction day with the balance on or before April 9, 2021. Warranty Deed to be granted with the cost of title insurance split 50-50 between the buyer and seller. Sellers to pay the 2020 taxes due in 2021 in full, with buyer responsible for all 2021 taxes. Sold subject to owners approval and all easements and restrictions of record if any. Auctioneers represent the sellers in this transaction. Buyer will receive 1st half rent at closing and 2nd half rent will be paid directly from current tenant to new buyer by October 1st. Remember the auction sale will be held on the property.

DIANE WYNTHEIN & LISA COX – OWNERS

Wieman Land & Auction Co. Inc. Marion, SD 800-251-3111 wiemanauction.com Kerner Law Office Closing Attorney 605-724-2313

Aerial Map



Douglas County South Dakota



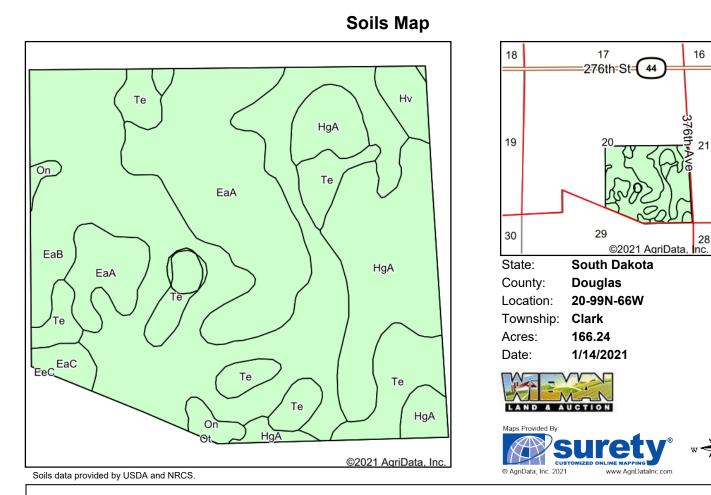
Field borders provided by Farm Service Agency as of 5/21/2008.

Surety Sustemized online mapping

www.AgriDataInc.com

Maps Provided By

© AgriData, Inc. 2021



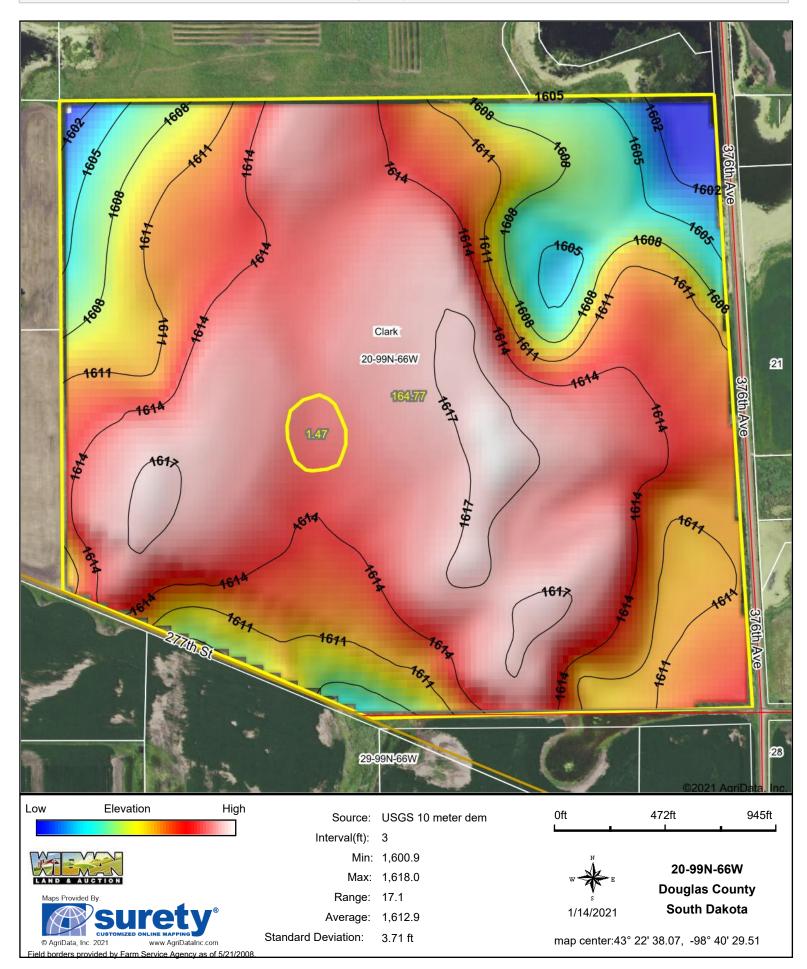
Code	Soil Description	Acres	Percent of field	Non-Irr Class *c	Productivity Index
EaB	Eakin-Ethan complex, 2 to 6 percent slopes	67.27	40.5%	lle	75
EaA	Eakin-Ethan complex, 0 to 3 percent slopes	37.33	22.5%	llc	84
HgA	Highmore-Walke silt loams, 0 to 2 percent slopes	31.49	18.9%	llc	85
Те	Tetonka silt loam, 0 to 1 percent slopes	22.13	13.3%	IVw	56
Hv	Hoven silt loam, 0 to 1 percent slopes	3.25	2.0%	VIs	15
On	Onita-Tetonka silt loams	2.39	1.4%	llc	77
EaC	Eakin-Ethan complex, 6 to 9 percent slopes	2.38	1.4%	llle	67
				Weighted Average	75.1

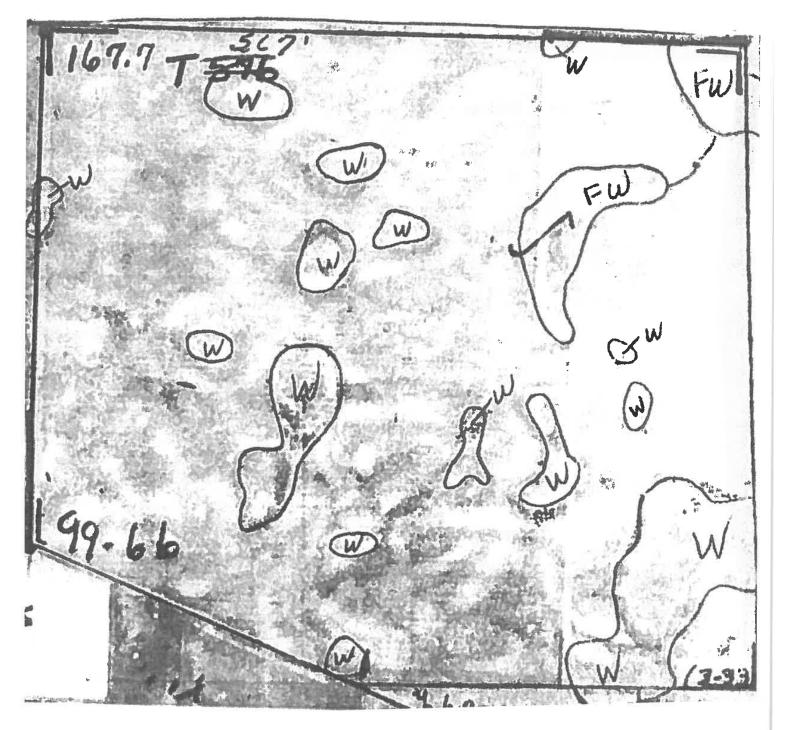
16

376th-A

*c: Using Capabilities Class Dominant Condition Aggregation Method Soils data provided by USDA and NRCS.

Topography Hillshade





Tract Number	3	567
Description	:	SE4 20-99-66
FSA Physical Location	:	SOUTH DAKOTA/DOUGLAS
ANSI Physical Location	:	SOUTH DAKOTA/DOUGLAS
BIA Unit Range Number	:	
HEL Status	:	NHEL: No agricultural commodity planted on undetermined fields
Wetland Status	:	Wetland determinations not complete
WL Violations	:	None
Owners	:	DIANE WYNTHEIN, LISA COX
Other Producers	:	None
Recon ID	:	None

Farm Land	Cropland	DCP Cropland	WBP	WRP	CRP	GRP	Sugarcane
166.25	166.25	166.25	0.00	0.00	0.00	0.00	0.00
State Conservation	Other Conservation	Effective DCP Cropland	Double Cropped	MPL	EWP	DCP Ag. Rel Activity	Broken From Native Sod
0.00	0.00	166.25	0.00	0.00	0.00	0.00	0.00

SOUTH DAKOTA DOUGLAS



United States Department of Agriculture Farm Service Agency

FARM : 1279 Prepared : 1/11/21 11:20 AM Crop Year : 2021

Form: FSA-156EZ

Abbreviated 156 Farm Record

/heat 12.60 0.00	
	53
om 82.90 0.00	116
pybeans 70.70 0.00	36

166.24 ACRES Douglas county land

276th St

TERMS: Cash sale with 10% non-refundable down payment auction day with the balance on or before April 9, 2021. Warranty Deed to be granted with the cost of title insurance split 50-50 between the buyer and seller. Sellers to pay the 2020 taxes due in 2021 in full, with buyer responsible for all 2021 taxes. Sold subject to owners approval and all easements and restrictions of record if any. Auctioneers represent the sellers in this transaction. Buyer will receive 1st half rent at closing and 2nd half rent will be paid directly from current tenant to new buyer by October 1st. Remember the auction sale will be held on the property.

Platte

FRIDAY, FEBRUARY 26TH AT 10:30AM

Auction will be held on the property, come prepared to buy!

AUCTION

Fuchs

Production Area

&

LAND

"We Sell The Earth And Everything On It!" 800.251.3111 | Marion, SD | WiemanAuction.com Wieman Land & Auction Inc., 44628 SD HWY 44, Marion SD 57043